
The 'Karawari Caves Precinct' of the Sepik River Basin, Papua New Guinea



Report prepared by Jennifer Gabriel and Paul Goreck December, 2014



Research in tropical societies



Published by The Cairns Institute, James Cook University, Cairns

ISBN 978-0-9941500-7-3



This report is licenced under a Creative Commons Attribution 3.0 Australia licence. You are free to copy, communicate and adapt this work, so long as you attribute James Cook University [The Cairns Institute] and the authors.

This report should be cited as: Gabriel, J. & Gorecki, P. (2014). *The 'Karawari Caves Precinct' of the Sepik River Basin, Papua New Guinea*. Cairns: James Cook University.

The views and opinions expressed in this publication are those of the authors and do not necessarily reflect those of the Cairns Institute or James Cook University.

This report is available for download from eprints.jcu.edu.au/

December 2014

Contents

Figures	i
About the Authors	iii
The 'Karawari Caves Precinct' of The Sepik River Basin, Papua New Guinea	1
The Sepik Basin: A Bio-Cultural Landscape	3
The Karawari (alt. Korewori) and Arafundi Region	4
A Storied Landscape	6
Trading Networks and Intercultural Exchange	8
Significance of the 'Karawari Cave Precinct'	11
The Spiritual Landscape	27
Paul Gorecki's notes on Bambiang Hamlet	31
Carved Spirit Figures	37
Ongoing Research, Activism and Management	43
Saving the Caves: notes from the field, by Nancy Sullivan	45
Chronology of Research	47
Reference Material	48
Special Acknowledgements	50

Figures

Figure 1: Life along the Arafundi	2
Figure 2: Upper Karawari and Arafundi Region, Sepik River, PNG	2
Figure 3: The Nombokopi Rock shelter with its present owners and guardians	4
Figure 4: Arafundi girl travelling alone	6
Figure 5: Woman with baby in bilum at Wagam Crossing	6
Figure 6: Kina shell stencil in cave	8
Figure 7: Kina shell at Auwim	9
Figure 8: Shell and nose ornaments	9
Figure 9: Armbands	10
Figure 10: Cassowary bone dagger	10
Figure 11: Stencil of bone dagger, Pundimbung Shelter	11
Figure 12: Paul Gorecki conducting research at Pundimbung Cave	13
Figure 13: Panels of cave art in Pundimbung Cave	14
Figure 14: Auwim Cliff which can also be seen from Yimas	14
Figure 15: Stencils over panel collapse, Pundimbung Shelter	15
Figure 16: Stencils and trophies, Pundimbung Shelter	16
Figure 17: Radiating stars shapes and concentric circles	16
Figure 18: Various stencil pigments, Timblari shelter	17
Figure 19: Living floor at Timblari shelter	18
Figure 20: Timblari rock shelter	20
Figure 21: Paigun shelter – hand stencil on tree	20
Figure 22: Stencils and geometric paintings, Kalapul Shelter	22
Figure 23: Pundimbung Cave	23
Figure 24: Pundimbung sacred chamber	24
Figure 25: Two men playing flutes in Pundimbung Caves	25
Figure 26: Edible leaf stencil – Pundimbung Cave	26
Figure 27: Haus Tambaran at Auwim	27
Figure 28: Sago bark painting at Auwim Haus Tambaran	28
Figure 29: Archaeological party in 1987 resting at Kambrimeri Gorge with Wagam Cave	
behind the trees just above Rhys Jones (standing)	29
Figure 30: Example of sago bark painting	32
Figure 31: Example of sago bark painting	33
Figure 32: Example of sago bark painting	34
Figure 33: Example of sago bark painting	35
Figure 34: Example of sago bark painting	36
Figure 35: Bambiang Haus Tambaran	37
Figure 36: Carving of Tamarat spirit	38
Figure 37: Carving of Enu spirit	38
Figure 38: Carving of Bowi spirit	38
Figure 39: Carving of Mareri spirit	
Figure 40: Sacred carving in Pundimbung Cave (Auwim Territory)	39

Figure 41: Ceremonial bowl at Christies Auction	42
Figure 42: Karawari charm	42
Figure 43: Contemporary research	44
Figure 44: Meakambut at Imboim hamlet	44
Figure 45: Documenting the caves of the Upper Karawari	45
Figure 46: Namata meeting	46

About the Authors

Jennifer Gabriel is a PhD scholar and tutor in anthropology in the College of Arts, Society and Education at James Cook University in Cairns.

Jennifer was born in Papua New Guinea. Her academic research interests include natural resource governance, Southeast Asian capitalism, World Heritage governance and community consultation in the tropics, research, and course development.

She is a Research Fellow of The Cairns Institute at James Cook University and is a member of the Australian Anthropological Association of Australia (AAS), Association of Social Anthropologists in Oceania (ASAO) and the Asian Studies Association of Australia (ASAO). She is currently working on an interdisciplinary collaborative project involving World Heritage Nomination and community consultation in Papua New Guinea.

Paul Gorecki is an anthropologist and archaeologist who received his Master degree in 1975 from the Sorbonne (Paris) and his PhD in 1983 from the University of Sydney. Between 1980 and 1995 he held academic positions at the University of Sydney, the Australian National University (ANU) and James Cook University. Since 1995 he has been a full time consultant in Native Title claims and in Cultural heritage management in Queensland. During his entire academic life, Paul Gorecki carried out archaeological research in Melanesia, principally in remote areas of Papua New Guinea (Wahgi Valley, Jimi Valley, Yuat Valley, New Ireland, Sepik River, Wewak Coast, Arafundi River, and Vanimo Coast). The report presented here is from results of a 1987 research carried out in the upper Arafundi River with the late Rhys Jones while they were both at the Research School of Pacific Studies, ANU. This report is dedicated to the memory of Rhys Jones.

The 'Karawari Caves Precinct' of The Sepik River Basin, Papua New Guinea

Midway up the slopes of the Andogoro, Moirutapa, and Kundiman mountains that rise up from the surrounding floodplains and separate East Sepik Province from Enga and Western Highlands Provinces in Papua New Guinea, are the traditional settlements of the Upland Arafundi people (Roscoe & Telban 2004:94). Galleries of stencils adorn the walls of caves once used as spirit houses and shelters by the Upland Arafundi people. In the limestone caves they buried their dead, initiated young men, and sheltered from their enemies. Common among the galleries of stencils are hands made by blowing, spraying or spitting a mouthful of ochre over an outstretched hand. The hand stencils are enduring personal signatures on the cave walls. These hands and other stencils (e.g. kina shells, cassowary feet and other prints) are yet to be dated but the extensive nature of the painted galleries that adorn the walls of these rock shelters, as well as other living traditions (haus tambarans, carved wood and stone figurines, bark paintings etc.) provide real insight into the culture and symbolic conventions of the semi-nomadic peoples who inhabited the caves.

Many of the caves were once multipurpose ceremonial, burial and hiding grounds. The caves were also used to increase success in warfare and hunting. These are places said to be first occupied by the ancestors. The caves are part of a spiritual landscape defined by rituals, stories, objects, and practices that are intimately linked to knowledge about life and ancestors. As Bruno David and Meredith Wilson (2002) emphasise, landscapes are not merely "out there" but are constructed in social engagement. The inscriptions of people's presence often remains as personal expressions of place marking, but these places and landscapes are socially and sensually anchored through the production of a sense of belonging. Paul Gorecki, who has had extensive experience of archaeological work in Papua New Guinea, believes the caves of the Karawari and Upper Arafundi could constitute "the greatest example of rock art in the whole of Melanesia" (Gorecki & Jones 1987a; 1987b:3). In 1987, Gorecki and Jones recommended that the caves received national protection before their location was publically revealed, in order to preserve the significance of the site for the people.

The caves and the associated cultural assemblage of practices, beliefs and knowledge are the expression of how the people of this area understand their relationships to places, landscapes and geography. These material and metaphysical expressions are the property of small groups of people living along the Arafundi River hills (Figure 1), whom are unique among tropical forest people firstly, because they lived almost entirely as hunter gatherers at contact, and secondly because they were the creators of a rock art tradition that made caves functionally equivalent to men's spirit houses (Roscoe & Telban 2004:94). The cluster of caves in at least three river tributaries, which include villages and hamlets in the upper Karawari-Arafundi region can be defined inclusively as the 'Karawari Caves Precinct' (Figure 2).

Figure 1: Life along the Arafundi


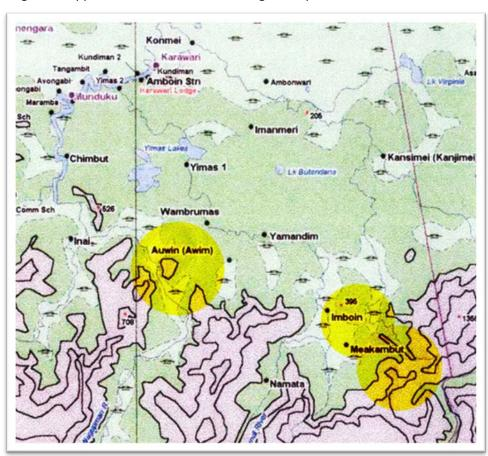


Figure 2: Upper Karawari and Arafundi Region, Sepik River, PNG



Map Courtesy of Edmundo Edwards: Cruz Mayor Expedition (2008) http://www.expedicioncruzmayor.com/kariwari-region-en.html?lang=en-GB

The Sepik Basin: A Bio-Cultural Landscape

The Sepik River is a place where peoples' livelihoods, identities, stories and belief systems have established an 'intrinsic cultural landscape' (e.g. Swadling et. al. 1988). The Sepik River Basin is one of the linguistically most complex areas in Papua New Guinea. This diversity may be partly explained by difficult terrains (extensive swamps and rugged mountains), and the small size of communities. Geomorphic events have shaped the Sepik landscape at various stages, but the cultural distinctions between and within groups along the river can only be partially attributed to environmental differences (Schuster 1990:69). Intercultural connections within the Sepik Basin can be attributed to the ways in which Sepik people borrowed/sold or leased elements of their ritual corpus to others. This included their skill in warfare, as well as their skill in ritual access to supernatural powers (Forge 1959 cited in Edwards & Sullivan 2008). Anthropologist Colin Filer (1990:127), proposed the notion that Sepik people "saw their world as a collection not of 'languages and cultures' but of cultural distinctions, reproduced and reinterpreted at many levels and in many ways without becoming 'things' associated with collections of communities'". Such a "spiritual culture of diversity" (Filer 1990:127), which places an emphasis on distinctions, defines the unique linguistic diversity of the Sepik region and is characteristic of the Sepik peoples as a whole.

The cultural connectivity of the Sepik River people with their environment has established common, yet distinct ways of ritualising the landscape to assert dominance over nature and the spiritual world, and to ensure success in warfare (in the past) and hunting. An array of ritual material, including sacred flutes, sculptures combining human and animal forms, carved masks and shields (to bring success in warfare and hunting), bark paintings, and spirit houses define the cultural connectivity of the Sepik River people, however subtle differences in style and cultural practices correspond to the areas along the river from which people come. In the inland regions of the upper Karawari and Arafundi ranges, known geographically as the 'Middle Sepik', 'hook figures' and 'hunting charms' were stored inside hidden caves. Initiations took place within special men's caves, which were the functional equivalent of 'spirit houses' for these groups of semi-nomadic people (Roscoe & Telban 2004:94).

The Karawari (alt. Korewori) and Arafundi Region

Across the southern end of the Sepik floodplains is a complex of intersecting tributaries referred to as the Upper Karawari Ranges, spanning some 85 kilometres (encompassing the Konmei, Arafundi, Wogupmeri, and Krosmeri Rivers). The wide marshes of the Karawari-Arafundi region are interspersed with lakes, river beds and valleys. At the centre of this complex live a cluster of tribes (Inyai, Auwim, Ewa and Meakambut people)—these are the communities of the Upper Karawari and Arafundi region (Sullivan 2012).¹



Figure 3: The Nombokopi Rock shelter with its present owners and guardians

Photo: Edwards & Sullivan (2008:26)

The custodians of the caves in this region (Figure 3 above) were once semi-nomadic people who roamed the forests and foothills of the Central Range, and started to move down to the tributaries that run south of the Sepik River around sixty years ago. This coincides with contact and pacification by the Australian Administration through the work of its *Kiaps*

⁻

¹ The Inyai and Ewa are one and the same people: they are the EWA (that is their language). The Auwim and Meakambut are both the Penale people (as are Imboin, Namata and other Upper Arafundi people). Penale is the Upper Arafundi tribe and language, although towards Enga in Kaiam they refer to it as Andai. The Sumariop live on the Upper Karawari slightly south of the Ewa, and they are related to the Gadio Enga but have their own language: Yaravat and Latoma are their villages. The Alamblak are also in the area, and although they are not cave owners today, they have in-married with all these people. Their villages are Sikaim and Chimbut on the Upper Karawari (Nancy Sullivan pers comm. to Gabriel, Oct. 16, 2014).

(Patrol Officers). Of these tribal groups, the Meakambut people (numbering around 52 people in total, according to anthropologist Nancy Sullivan), remain one of the last seminomadic communities in Papua New Guinea. The Penale (Meakambut and Auwim) are almost certainly the last rock art producing cave dwellers in the Sepik region (Edwards & Sullivan 2008). They still hunt in the mountains and stay sometimes for weeks in the rock cave ledges and hunting grounds, although this has become less frequent (Sullivan 2012:7).

The upland people of the Arafundi River (in the mountains 200m to 400m above sea level) are culturally distinct from their lowland neighbours, and historically had very different subsistence regimes. The upland people were largely mobile and lived in scattered hamlets that made up loose village groups, but were always moving to engage in shifting cultivation of sweet potatoes, yams, taro and banana, supplemented with wild sago (Roscoe & Telban 2004:96). The settlement patterns of the lowland people changed in the Second World War following Japanese incursion along the river, where three base camps were established at the present sites of Yamandim, Imboin, and Tungum. After Japanese troops fired upon the people, dogs, pigs and game, the people fled to temporary camps in the swamps, forests and mountains (Roscoe & Telban 2004:98). The introduction of Christianity radically modified some of the traditional practices of the lowland people, but initiation was still practiced by people of the Karawari well after 1950. Following World War II, when the Australian Administration expanded its control over the region, a Patrol Post was established at Amboin in 1962. Contact patrols were conducted in the mountains and the Meakambut were the last group in this area to be affected by direct European contact. Although they were said to have been 'pacified' the Meakambut remained 'traditionally dressed' as late as 1991 (Hablerland 1966:40; Roscoe & Telban 2004:98). When anthropologist Borut Telban, visited the area in 1991, they still lived semi-nomadic lifestyles of hunting and gathering, the men wore kina shell necklaces and cordyline leaves under a bark belt and the women were dressed in grass skirts (Roscoe & Telban 2004:99).

In 1987 Gorecki and Jones also noted that in the villages of Auwim, Imboin and Namata there was still a high degree of traditional clothing, including women and girls in grass skirts (Figure 4) as well as men, women and children wearing sea shells ornaments. One young boy was wearing an unusual necklace consisting of a tree kangaroo tail, its genitals, and a small fish skull. Women were seen carrying their infant in a *bilum*, with a segment of sago palm frond used as a cradle (Figure 5). Some of these *bilums* used to carry infants were found in caves (see below). Other traditional activities were observed on a daily basis by Gorecki and Jones. They also participated in a highly successful *Derris* root fish poisoning activity at Yimetua (in Auwim language), also known as *Yarbne* (in Yimas language)², on a tributary of the Karawari from where there was a superb view of the impressive Wogupman River gorge. Fish traps, eel traps and pig traps, all made of bush material were regularly seen. And, of course, all men on the move always carried bows and arrows, often accompanied by hunting dogs.

_

² Yimas is one of six member languages of the lower Sepik family (Foley 1991:1)

Figure 4: Arafundi girl travelling alone



Figure 5: Woman with baby in *bilum* at Wagam Crossing



Photo: Paul Gorecki (1987)

A Storied Landscape

The late British anthropologist Anthony Forge was one of the earliest to visit the Upper Karawari region to purchase artefacts for a museum. This was in 1959, and Forge was particularly impressed by comments and stories about objects found in caves of the Karawari mountain country (pers. comm. 1987 to Gorecki).³

In 1966, Patrol Officer S.H. Smith set off to make contact with the Meakambut. Smith described the Meakambut tribal area as confined by an arbitrary line drawn from Imboin on the Arafundi River extending in an easterly direction to the Maramuni and Yuat rivers junction: "All the ground south of this line, bordered by the Maramuni in the east and north and the Arafundi River in the west, is controlled by the Meakambut's who range at large over the whole area" (Amboin; Smith; 6-66/7). The Meakambut were not happy with the idea of the patrol visiting their village and tried to prevent contact by telling the patrol officer that the road up to their camp was too steep for Europeans. Interpreters who could speak the Meakambut language said the real reason behind their reluctance was the caves, which contained sacred stones. The Meakambut believe that from these stones all the people in the Karawari areas including the white men emanated (Amboin; Smith; 6-66/7).

.

³ His relevant 1959 documents, which we have not consulted, are lodged with the Tuzin Archive for Melanesian Anthropology (Collection MSS 411), University of California San Diego (New Guinea Diary, May 12th to August 8th, Box 9 Folder 4; Typed notes: Karawari Upper River 24/6.5 Box 7 Folder 20; Box 25 Folder 16; Box 27 Folder 4; and Box 27 Folder 5).

At the time of contact, the villagers of this area, Pundugum, Avremi and Arambro, were beginning to establish permanent villages, but there were still a large number of people roaming in small bush camps. Of all 3 villages some 40% of the Arambro villagers still spent their time wandering in the area between Arafundi and Karawari Rivers and living in small bush camps (Amboin; Redmond, 2/61-2). Patrol Officer Redmond wrote:

The people are freely decorated. Most of them wore ropes of *giri-giri* and assorted sea shells around their shoulders and waist with the prestigious gold lip hanging from the neck. Circular cassowary quills pierce and hang from the nose and ear lobes.

When the patrol arrived at the settlement of Andambut it was noticed that a number of young lads who were aged between 12 and 15 years, were undergoing a period of initiation. The initiates were very colourfully turned out. Their skins had been painted with certain vegetable oils until shining with a bright red colour. Upon their faces was painted blue, star shaped markings, and their hair had been rubbed with oil so that it hung nearly shoulder length in curled ringlets. The upper sections of their bodies were almost wholly covered with ropes of *girigiri*, gold lip [kina] shell etc (Amboin; Redmond, 2/61-2).

The villagers to the south carried out a subsistence form of agriculture moving from sago stand to sago stand, establishing more permanent settlements and planting other crops such as bananas and taro. The location of the villagers' sago determined the position of hamlets. The Auwim are one of the Penale communities who now reside beside their western neighbours, the Alamblak and the Ewa, at the base of the mountain that holds their rock shelters and caves, which were once used as semi-permanent homes. By moving beside or near the river and establishing a more permanent settlement, the Auwim became much more like their lowland neighbours, and are painters of the sago 'bark' that decorate the men's houses of Alamblak and Ewa communities. The Auwin adopted the practice of bark painting after coming down from the mountains and settling in the riverine areas, most likely to legitimise their claim to the riverside land and reinvent their identity to reflect a more sedentary lifestyle (Sullivan 2012). The Penale communities of the Upper Karawari-Arafundi region share an origin story involving a big white rock limestone cliff face called Kopao or Kopau, which has a crack (or door, or vagina), and is referred to as a bloodstone which bleeds. This is the place where all the Penale are said to have emerged, one by one leaving the spirit world for the rainforest outside the 'door' (Sullivan 2012:7).

⁻

⁴The Auwim say they were the first group out, followed by the Imboin, Yamandim, Namata, Andambit, and finally the Meakambut (Sullivan 2012).

Trading Networks and Intercultural Exchange

In the 1960s, anthropologist Eric Haberland (1966:38), observed that cultural influences from societies to the north were heavily present on Arafundi culture, indicating extensive pre-contact trade and exchange links (Roscoe & Telban 2004:101). A couple of years later Patrol Officer S. H. Smith noted that the Meakambut people possessed necklaces made from shells which he believed over the years had found their way through trading routes from the Murik Lakes some 230 miles away at the mouth of the Sepik River (Amboin; Smith, 6-66/67). In 1987, archaeologists and anthropologists Paul Gorecki and Rhys Jones (1987a:4) documented 22 stencils of Kina shells (e.g. Figure 6) in three caves located on the Upper Arafundi. They posit that these were traded across the central mountains of New Guinea from Torres Straits before European arrival. A kina stencil in a sacred cave known as 'Limbot' is said to have been worn by the spirit of the cave itself, named *Wandak* who is now inside the kina shell at Jimboin shelter, which also has panels of hand stencils (Jones Field Notes; 1987).





Figure 7: Kina shell at Auwim



Shell ornaments, cassowary daggers (some of these could be from human femur bones as well), nose ornaments, necklaces of cowrie shells and an armband of green snail shells were documented in some the caves (Figures 8, 9 & 10) by Gorecki and Jones (1987a and 1987b). Bone daggers were often associated with homicide stories. Some of these daggers can also be made from human femurs (or thigh bones; Figure 11).

Figure 8: Shell and nose ornaments



Figure 9: Armbands



Figure 10: Cassowary bone dagger



Figure 11: Stencil of bone dagger, Pundimbung Shelter



Significance of the 'Karawari Cave Precinct'

Archaeological research by Paul Gorecki and Rhys Jones in 1987 was the first systematic documentation of the rock art, conducted in ten of the caves in the upper Kawarari-Arafundi region. Gorecki and Jones were told by local people that they were the first outsiders to have been shown the caves above Auwim and above Imboin. Gorecki and Jones recorded 945 'art' motifs in total. This was entirely different to the art sites of the Yuat Gorge visited by Gorecki in 1983 (Gorecki and Gillieson 1989).

Many other shelters with no art were also recorded. In addition to this, other shelters and caves, some of these very large, were observed from a distance. Permission to inspect these was not received at the time of Gorecki and Jones visit, as the respective traditional custodians were away from Auwim and Imboin. Gorecki and Jones were under the firm belief that what was observed was only a small sample of the real living rock art culture of the region (see Figure 12).

The most important sites visited by Gorecki and Jones, or those about which they received detailed information, include (the code number is the one lodged with the Register of Sites, Papua New Guinea National Museum):

CTZ	Timblari	CUA	Yanbimban
CUB	Massendenai obelisks	CUC	Ombremas Standing Stones
CUD	Imboin	CUE	Limbut
CUF	Paigun	CUH	Yuminim
CUI	Wagam	CUJ	Amboise
CUK	Wangelia	CUL	Kalapul
CUM	Kandamati	CUN	Pundimbung
CUO	Mambanekandja	CUP	Yembinambasekim
CUQ	Pukan	* 5	Yuan
* 5	Nadim		

They were also told of other significant caves and sites in the region which could not be visited despite the interest of village people to have these sites recorded. These include:

Ewa country: letter from Christian Kaufmann to Paul Gorecki (26/11/1985): shelters in Ewa country, upper reaches of Karawari right branch. Ask Inyai people to take you to their old site 'Wiabi' and their rock shelters in the vicinity thereof, e.g. 'Ledagi'.

Two Imanmeri men wanted to take Gorecki and Jones in their country to record two significant caves.

Residents of Ombremas (apparently wrongly mapped as Warlamas) wanted their standing stones and other relics recorded.

Shelters in the Arafundi River which were missed, or could not be seen and for which only limited information was received include Ambut and Komekandem, an indication that there were many more to be visited in the numerous gorges.

At Imboin village a number of Meakambut men wanted to take Gorecki and Jones to the gorges behind their village to record a large number of caves containing various objects and rock art. It was said that these included stencils of hands, shell necklaces, stone axes, human feet, human heads, etc. It was stated that one of the most important caves for the Meakambut people was 'Aikaim'.

⁵ Code number not available

Figure 12: Paul Gorecki conducting research at Pundimbung Cave




Photo: Rhys Jones (1987)

In a confidential report they described a "new rock art province" and noted this "may be one of the most complex manifestations of rock art in New Guinea and ranks with the major rock art provinces of Australia" (Gorecki & Jones 1987a:1). In terms of antiquity, Gorecki and Jones established that the most recent phase of the religious and other traditions associated with the stencils extend to within living memory (and indeed are still being practiced), but they also believed "on archaeological grounds that the tradition extends back a considerable period of prehistory" (1987a:7).

In several sites there were examples where blocks of rock had exfoliated from the cliff face and fallen to the ground. In some cases there were faded motifs on the outer faces of these rocks. Within the hollow from which the rocks had fallen, further paintings had sometimes been applied. In other sites, underneath the most recent motifs which we were able to identify, there was a weathered smear of pigment consisting of previous superimposed painting episodes of considerable antiquity (Gorecki & Jones 1987a:7-8).

Figure 13: Panels of cave art in Pundimbung Cave



The village of Yimas was the main base camp used in 1987 by Gorecki and Jones. This is a most beautiful location right along the right bank of the Arafundi River, surrounded by extensive swamplands and lakes. Further upstream from Yimas, Auwim hamlet was another base camp. It is inland and accessible from the hamlet of Bambiang, on the left bank of the Arafundi River. Auwim is located at the base of a very high white cliff that can be seen from Yimas (Figure 14). The last base camp was Imboin, still further upstream and on the left bank of the Arafundi River. This is the last point that can be reached by canoe.

Figure 14: Auwim Cliff which can also be seen from Yimas



When Gorecki and Jones documented a series of ten rock shelters in the high limestone escarpments behind the Upper Arafundi villages of Auwim and Imboin they noted that in one cave "more than 60 metres of cave wall or roof are decorated with continuous panels of art" (Gorecki & Jones 1987a:2). The cave contained more than 500 hand stencil motifs (painted with ochre or clay) (Jones Field Notes; 1987:28). They also noted that the same pigments of red ochre was used for the bark paintings in the men's houses (haus tambaran; Gorecki & Jones 1987a:5). Also observed were eroded decorated slabs detached from the rock surface, suggesting 'considerable age', as well as 'ancient faded superimpositions' indicating "that the origins of this art extend back to antiquity" (Gorecki & Jones 1987a:3). Figure 15 illustrates an example of a large slab of rock face which had fallen down. New stencils have been added on the fresh surface of the rock face. On this illustration, one can see stencils of hands as well as three bone daggers and one kina shell.

Figure 15: Stencils over panel collapse, Pundimbung Shelter



Photo: Paul Gorecki (1987)

Some of the caves were used as camp sites by hunting parties, others were associated with key origin stories, while others were of extreme ritual significance, containing powerful ritual art and "relics". Panels of cave art (such as Figure 13 above), included geometric designs, radiating stars and concentric circles (Figure 17), and cassowary daggers (Gorecki & Jones 1987a). Paintings and stencils can be polychrome or of various colours. Objects of various significance are left at many of the caves visited. For instance, at Pundimbung Cave, stencils of hands were predominantly made with various red pigments, as well as white and yellow pigments; in addition to this, the same site has a large collection of significant objects including hunting trophies (Figure 16).

Figure 16: Stencils and trophies, Pundimbung Shelter



Figure 17: Radiating stars shapes and concentric circles




Photo: Paul Gorecki (1987)

Paul Gorecki noted that in the Timblari rock shelter (Site CTZ; site numbering follows the one of the Site Register, Papua New Guinea National Museum), which appears to have been used as a base camp while foraging in the area, there were a minimum of 146 hand stencils (100% of the shelter's rock art) of different colours and a skull of an Iniai woman. Team members did not know who that woman was. Some of the hand stencils appeared old, with "a fair amount of graffiti as well", indicating the continued use of the shelter in

contemporary times. An interesting feature Gorecki observed was a number of branches hanging over the activity area which are used to hang bilums, baskets etc (Figure 20). The colour of the hand stencils varied, from red, yellow, pink, brown and other variations along these base colours (Figure 18). It appears that the ochre was mixed to obtain the 'right colours' (Gorecki Field Notes; 1987:78-80). No pottery or stone flakes were seen on the shelter floor.


Figure 18: Various stencil pigments, Timblari shelter



Photo: Paul Gorecki (1987)

The floor of Timblari shelter had ample evidence of contemporary use, with numerous well preserved fire places and an ash deposit (Figure 19). The wall and ceiling of the shelter were covered with soot, but numerous organic remains were present. These included a broken wooden comb and the bamboo string of a bow. Food remains included betel nut and canarium shells ('galip').

Figure 19: Living floor at Timblari shelter



Yanbimban (Site CUA) is another shelter heavily used during hunting and fishing trips. It has sweeping views over the Yimas Lakes. At the time of its inspection, the shelter had five fire places along a 50m ledge, and only up to 4m wide. Only 6 hand stencils (yellow and red) were observed on the shelter wall. Its floor was littered with recent occupation activities.

Limbut shelter (Site CUE) was also most interesting, in part because of the story linked to it, (but note that it seems to be a story identical to one recorded at Pundimbung; see below). Gorecki and Jones could find only five hand stencils in this shelter. It is a sacred cave which is inhabited by a spirit called Wandak. Although kina shells (mother-of-pearl shells) were common here before the arrival of Europeans, one of these shells was particularly tied with the spiritual history of Limbut. This kina shell was called Gemengain and was worn by Wandak.

At the front of Limbut grows sacred bamboo. It was said that a long time ago people did not make flutes with bamboo but with plain wood. The 'cry' of these flutes was limited. Two men were living in the water, Kapon and Kupun. In reality they were bamboo disguised as men. One day they planted the bamboo in front of Limbut shelter, put the great spirit, Wandak, inside the bamboo and tied the kina shell Gemengain on it. Kapon and Kupun talked to Wandak and then the flutes made from this bamboo had a good 'cry'. Wandak gave permission for the bamboo to be planted a many other locations.

Women can listen to the sound of the flutes but they are forbidden to see them. Today the two men, Kapon and Kupun, still live inside Limbut, a shelter found right beside the Arafundi. The kina shell Gemengain has been collected from Limbut and is now kept at Imboin. Wandak lives now inside the shell.

Mendal (or Mental; Site CUG) shelter is another example of a secular location used as a base for hunting and gathering activities. It consists of two narrow ledges, an upper one and a lower one. It contained two fire places, one of these with an abundance of cooking stones. It was clear to the party that a rather substantial meal had been prepared recently at Mendal. No rock art was found at this site.

One of the shelters inspected by Gorecki and Jones, known as Paigun (Site CUF), was particularly significant to one of the team members because this is where he was actually born. Paigun also had a number of stencils of hands and objects, as well as memorabilia belonging to a deceased woman. An additional significance of the site to the field member was that at the front of Paigun his recently deceased elder brother made a stencil of his hand on a tree (Figure 21). This is a very rare documented occurrence. The skull of the deceased brother is now resting at Yuminim shelter (Site CUH). The strong links between Paigun and Yuminim shelters, the team member, his birth, his mother and his brother are a significant proof that the culture is alive and traditions are still followed and respected in these caves and rock shelters.

The rock art at Paigun already existed when the team member was born and there is no knowledge on who made it. It consists of 42 motifs, including numerous red stencils of hands and feet, and two white stencils of hands. A number of red kina shell stencils, all of a different size, were also present. One unusual circular stencil was interpreted as being of a *Conus* shell ornament.

Some of the most important caves are highly inaccessible. Yembinambasekim shelter, for example (Site CUP), once had a tree to climb down along its exposed roots to gain access, but the tree was gone when Gorecki and Jones visited the area. The shelter is located high above vertical cliffs and is known to be a sacred site. Another cave not easily accessible is Pukan shelter (Site CUQ) which is said to contain bone remains in huge quantities of men, women and children, as well as stencils (Jones Field Notes; 1987:114-115). It is said that Pukan can be seen from Yembinambasekim.

Figure 20: Timblari rock shelter



Figure 21: Paigun shelter – hand stencil on tree



In caves imbued with religious power, uninitiated young men and all women were forbidden. These restricted caves were often located in very remote sites and marked with groves of sacred cordyline and bamboo (Gorecki & Jones 1987a:2-3). One such cave, Yuat Cave was used exclusively by men and initiated boys. Women were not permitted in this cave (Rhys Jones Field Notes, 1987:1). Another cave called Nadim was said to be Tambu (taboo) and nobody was allowed to go there. At its base is a pink colour rock surface, stained from the practice of penis piercing (Jones Field Notes; 1987:73).

Historically, young men would be secluded in rock shelters to learn sacred culture knowledge and associated skills such as playing the flute or sago bark painting. Initiation also involved having the urethra pierced with cane reeds, and the initiates would cover their hands in blood and make hand stencils along cave walls (Sullivan 1998). In one of the caves a "huge panel of blood stains" was noted. In another cave, Jones observed a *pitpit* tool for piercing the penis, stored in a crevice within a "flute shelter" (Jones Field Notes; 1987:32). A bamboo implement was used for piercing the urethra of the penis and spraying blood onto the rocks (Gorecki & Jones 1987a:6).

The most remote cave visited, and one of the most important sacred sites is called Kalapul (Site CUL), located after a six day walk from the archaeologists camp base, 800 metres up almost vertical faces of wet rock (see cover photo). In his field notes in 1987 Gorecki noted that the stencils in the cave (190 recorded stencils) were not recent and were made many years ago. Among these stencils was one cowrie shell *bilas* (Pangalim), seven sea shell rings (Kundumulem), and a rope of cowrie shells (Kablem). It also had paintings of radiating lines, a bicolour ring (Kundumulem; with the inner ring in yellow ochre and the outer ring in red ochre), and a cassowary foot. A minimum identification (with the assistance of team members) of stencil motifs at Kalapul includes: 24 right hands, 31 left hands, 28 hands, 10 right hand and arm, 7 left hand and arm, 3 hand and arm, 2 finger 'messages', 6 kina shells, 1 shell nose peg, and 2 shell belts/ropes. Paintings included 16 geometric lines, 13 circles and 18 red stains. For instance, Figure 22 illustrates three complex geometric figures, including a form of 'lattice'/chevrons at the top; one can also see numerous stencils of hands and one shell bracelet.

Figure 22: Stencils and geometric paintings, Kalapul Shelter



The cave was being used to perform 'magic', including poison and to conduct ritual dances. The men played the male and female bamboo flutes while dancing. It was during these dances that the paintings were made. "Some of these are dark red", Rhys Jones noted: "This is from human blood from the initiation ceremonies". All the birds with dark red colours were also said to have been created here, and then left for their respective environments. Gorecki was told that all people in Papua New Guinea have their roots in this cave and no woman had yet seen the cave (Jones Field Notes; 1987:100-104).

A slit-drum (garamut) was at the entrance of Kalapul. Once the cave was reached by the Gorecki and Jones patrol, a smoke fire was lit and the garamut was beaten. This was immediately acknowledged by the Namata village, a long way below the cave and across the valley, from where one could hear a reply by the Namata garamut and one could see a smoke fire rising. Gorecki and Jones recorded in detail a most important myth originated at Kalapul but the story teller made it very clear that he wanted the myth to remain confidential.

Gorecki and Jones were told that nobody is allowed to spend the night at Kalapul; as a result the overnight bivouac was spent at Kandamati shelter (Site CUM), some 200m south of Kalapul. This was a difficult night because the shelter was really only a 50m long cliff ledge, and very narrow. Despite the rather dangerous aspect of the site, complex and distinctive art was present on the wall surface, some of it being at incredible height given the narrow width of the ledge. Kandamati had a range of painted geometric motifs. It also had one painting of an animal foot with four digits. Some 3.5m above the ground there was a clear stencil of a *bilum*. Stencils of the usual red hands were present as were stencils of hand and

arm. It included 7 left hands, 3 hands, and 2 left hand and arm. Six red stains (possibly human blood) of a cultural origin were noted on the entire 50m length of the ledge.

Another important sacred cave is Pundimbung (Figure 23; site CUN), located high up on a steep gorge (Gorecki & Jones 1987a:3). In Pundimbung shelter, small stone flakes were found. These flakes, called *Mamkas*, were used for cutting the skin of initiates (Rhys Jones Field Notes; 1987:68). 580 individual motifs were documented in this cave (Gorecki & Jones 1987a:6). Pundimbung cave contains a section for women, however in the main part of the cave women are strictly forbidden. A sacred chamber was built on the side of the shelter in which powerful and sacred objects were hidden from women and uninitiated men (Figure 24).

Figure 23: Pundimbung Cave






Figure 24: Pundimbung sacred chamber



In this chamber, sacred bamboo flutes were kept. The flutes were originally from the *haus boi* (*haus tambaran*). After missionaries told the people to destroy the images of the spirits, many sacred objects were destroyed and the men's house was burnt, but the sacred flutes were secretly kept in a cave until a new *haus boi* was built (Jones Field Notes; 1987:69). Old bamboo groves were observed by Jones at this site, which was once an ancestral village. Many caves are also repositories of sacred or important objects, smuggled there in the old days without the missionary's knowledge.

Following the overnight stay at Pundimbung, Gorecki and Jones were witness to a most powerful moment, confirming the strong continuity of ritual practices among people from the Karawari Caves Precinct. Two members of our party, young Auwim men, decided to borrow the bamboo flutes from the sacred chamber. These men were at different stages of initiation, one being allowed to play only the female flute while the other could also play the male flute. They played and danced in that cave a number of different tunes, in a magic theatre that was a shelter covered with rock art (Figure 25) and spectacular views over lushed vertical gorges. Gorecki and Jones felt extremely privileged to share this unique spontaneous experience.

Figure 25: Two men playing flutes in Pundimbung Caves



Pundimbung cave is said to be the place from which all human language emanated:

There was once a time when the landscape had not been formed, there were no people, there were no names and no languages. Only the two sacred bamboo flutes existed, one male and one female, who inhabited the cave. In the time of creation, they formed the landscape, made people, who then were dumb. To distinguish one group of people from another, the two flutes gave languages to certain people and placed them in a landscape, each speaking a different language. At the cave itself, esoteric and secret male rituals were carried out, enacting and celebrating these creation events (Gorecki & Jones 1987b:6).

One story about the sacred bamboo flute recounts a tale of a waterhole, a bamboo flute, and two boys with the same names of the spirits Kapang and Kupun. The story ends with the people being given a bamboo shoot to plant with instructions that when the old flute rots, they should make new ones with this bamboo. Rhys Jones noted: "Now all the people have kept these traditions" (Jones Field Notes; 1987: 53). This seems to be the same myth as the one recorded at Limbut (see above).

Numerous bone dagger stencils were also present; these, usually made of cassowary or human bone, normally reflect homicide events. But no such story was told to Gorecki and Jones at Pundimbung. Overall a minimum of 562 stencils and 18 paintings were recorded at Pundimbung. Stencils recorded include the following minimum number: 133 right hands, 141 left hands, 121 hands, 38 right hand and arm, 29 left hand and arm, 12 hand and arm, 12 right foot, 18 finger 'messages', 8 kina shells, 13 shell rings, 1 turtle bone, 2 megapode foot, 2 dog paw, and 1 steel bush knife (machete). One unusual stencil was interpreted by

team members as being of a leaf used to wrap tobacco for a smoke; its local name is *Mandi*. There was also a stencil of an edible leaf (Figure 26).

Figure 26: Edible leaf stencil – Pundimbung Cave



Photo: Paul Gorecki (1987)

A nearby cave (Yembinambasekim; Site CUP), with almost vertical cliff drops was used when the village was occupied. The now extinct village of Ang-garik (or Angalip), also known as a 'Big Place', was located at the top of a cliffed peninsular and exhibited "extra-ordinary defensive properties in the days of head-hunting" (Jones Field Notes, 1987:71). The location of the former Angalip settlement is littered with pottery sherds, with an obvious presence of pottery from the Chambri Lakes. This location was not a sacred site, it was a *ples*, a settlement where there used to be two villages.

Gorecki and Jones, and members of the party could not climb down to Yembinambasekim, it was now physically impossible to do so. It was stated that the cave contained rock art and many important objects. Among these are 2 clay pots, 2 flutes, the male flutes made with 'tulip' wood while the female flute is made with *kumba* wood (these are the old types of flutes). Women and children were not at all allowed to see these flutes. It is said that Pukan shelter (site CUQ) can be seen from Yembinambasekim (site CUP).

Gorecki and Jones were told that the flat mountain top above Pundimbung was the original settlement of the Inai people. Following some trouble at the head of Maket *baret* (drain/canal), the Inai people left towards the Wogupmeri River. The Angalip people have their origin at the head of Maket while the Inai people have their origin at Angalip and Pundimbung.

The Spiritual Landscape

The haus tambarans of the Karawari-Arafundi region, like the more elaborate versions along the Sepik River, are places where groups of men perform the rituals and rites of passage ceremonies that are believed to be of vital importance for the economic, political, and ancestral well-being of the community. Haus tambarans such as those of the Yimas people contained ritual objects including huge slit drums (garamut) adorned with carved crocodile heads. They also contained 'hook figures' (Yi'pwons), said to be the personification of hunting demons. The figures were pivotal to the preparation for war and hunting. Other haus tambaran, such as at Auwim (Figures 27 & 28) and at Bambiang are covered by sago bark paintings.


Douglas Newton also travelled up the Karawari River in the 1960s and collected artefacts from caves (e.g. Hamson 2013; Newton 1971). Regarding the significant role played in the region by Yimas, the anthropologist Douglas Newton (then director of the Metropolitan Museum of Primitive Art, New York) made the following recommendation to Paul Gorecki:

I do recommend a visit to Yimas, the old village was abandoned probably about the 1940s. It is a spectacular site on 3 levels, with sunken ramp up the first used for defensive purposes. The many monoliths around the top level are said to have been originally painted and connected with divinatory dreams before raids. Altogether there were 6 house tambarans. (Doug Newton, letter to Paul Gorecki, 23/4/1986)





Figure 28: Sago bark painting at Auwim Haus Tambaran



In 1964, an Administration Patrol noted bark paintings covering two walls of the men's house called Kumini at Arambro on the Upper Arafundi River. The patterns were said to embody the spirits Wobo and Wangu (Amboin; Stobart 1/64-5, 1964):

... paintings in "Limbom" were brought back with the patrol destined for the "Haus Tambaran" at ANGORAM. These covered 2 walls of the men's house called KUMINI at ARAMBRO. Although the patterns do not represent any specific feature of them, they are supposed to embody the spirits WOBO and WANGU. These spirits were created by KOBUNG, the ancestor of the area, while at the KAMBRIMERI GORGE, after his journey form the SE (MARAMUMI River). KOBUNG gave these spirits to the people of the area to idolize and form a basis for spiritual life (Amboin; Stobart 1/64-5, 1964).

The same spectacular Kambrimeri Gorge, upstream from Imboin, was many years later also traversed by Gorecki and Jones (Figure 29). Wagam shelter (Site CUI) is found at the lower entrance to Kambrimeri Gorge. Gorecki and Jones' party spent the night in the shelter during which there was an incident. Indeed, from a crack in the back wall of the shelter a snake came out causing panic among sleepers. It was promptly killed and thrown in the Arafundi just below the shelter's entrance. Turtle fishing is said to be particularly good at Wagam.

Some memorabilia of deceased women were in *bilums* left along the back wall. One of these *bilums* with a sago frond cradle was one of those in which an infant was carried around. It was stated that the baby had died, and as a result the *bilum* was left at the shelter. Exactly the same event happened at Amboye shelter. Wagam had numerous hand stencils, mostly in red, and also some paintings of chevron and parallel line motifs. Stencils included 5 right hands, 16 left hands, another 16 unidentified hands, and 1 finger 'message', that is, a stencil of fingers only interpreted by Gorecki and Jones (admittedly in a very subjective manner) as being a 'message'.

Ten hand stencils were recorded at Amboye (Site CUJ) The floor of the shelter had ample evidence of recent occupation. Against the back wall were two *bilums* of deceased women. One of these contained a wooden sago pounder. The other *bilum* had a segment of sago frond which was used as a cradle to carry an infant (as it was the case for a *bilum* found at Wagam shelter). Gorecki and Jones were told that the infant died, and as a result the *bilum* was abandoned at Amboye shelter.

Figure 29: Archaeological party in 1987 resting at Kambrimeri Gorge with Wagam Cave behind the trees just above Rhys Jones (standing)




Photo: Paul Gorecki (1987)

Eike Haberland (1966:43-44) was the first European to record sago bark paintings among the Penale people, when in 1961 he collected 26 bark paintings from the men's house at Auwim, which are now stored in a museum in Frankfurt. The bark paintings are associated with initiation and played a pivotal role in preparing boys for adult spiritual life.

Patrol Officer T. Stobart outlined the significance of the paintings in processes of initiation:

During their initiation the young boys are kept in the house with the painted walls for 2 months during which time they cannot be seen by women. If they go outside and go they must, male relatives cover the initiate with their bodies. The reason for the initiate staying inside the house apart from hearing all the legends and learning the necessary skills of adulthood is to allow the spirits time to view him. After this period there skin is cut and adult life begins (Amboin; Stobart 1/64-5, 1964).

In 1987, Paul Gorecki documented what he described as "quite an extraordinary haus tambaran" containing named sago bark paintings covering all the internal posts and walls (Figure 30), as well as geometric paintings on some ceiling beams, at a hamlet between Yimas and Auwim called Bambiang (Gorecki Field Notes; 1987:86-87). This sacred house was not built for the tourist trade but was entirely built for secular customs. Notes made by Gorecki about these bark paintings are as follows, written down in a hurry:

Paul Gorecki's notes on Bambiang Hamlet A most important myth as represented in a story of 9 bark paintings (sago bark)

PPG (5 September 2014):

This is a partial version of a most important myth found at least among the Auwim people. I believe it is more widespread among communities in this region of the Sepik basin. Among the Auwim people the myth is expressed through nine panels of paintings drawn on sago palm fronds (Pangal). While passing through Bambiang Hamlet in 1987, we were lucky to meet a man (Andreas Kandanbui) who was in the process of painting a new set of nine panels about this myth. He was using natural pigments for this (see my slides). Rhys Jones commissioned a copy of the first of these panels (Pendam Nekimunga) and I did the same for the panel entitled Pendam, said to be the most important in the story. The artist informed us briefly that these bark paintings illustrate three important myths: bamboo flutes, water, and sun. Auwim Hamlet also has an impressive *Haus Tambaran*; here sago bark paintings were made by Tikas Wapanapi. From a visual perspective, it is Wuk, presented below as Panel 9, which is radically different than the others and appears to be the most important of them all but William Asanga insisted that it was Pendam, Panel 5 here, which is the most important.

William Asanga (he would have been in his early 20s then), who is from Auwim, took part in all our patrols in the bush. He was kind enough to narrate part of the myth as described on each of the nine panels (see below). I took these notes in a hurry, in a mix of English and Pidgin. William also informed us (see for instance Rhys Jones' notes for the 1 June 1987) that in the old days the Auwim people did not make these paintings. It was the Angalik people who did them (see my map for the rough location of the now abandoned Angalik which was visited by us; it is further into the mountains south of Auwim). It is only in the days when William's father was a young boy that the Angalik people came down from the mountains and merged with the Auwin people that the Auwim people started to paint these boards.

Bambiang is located on the Arafundi, upstream from Yimas and Warlamas. It is at Bambiang that we picked up the walking track leading up to Auwim. There is a spectacular *Haus Tambaran* in Bambiang, with sago bark paintings covering all the walls and the internal posts. A photographic record was made of this building (see Figures 30-34).

Another central character in William's story is a man named Kondem. He is at the origin of all the bark paintings, the designs of each of these being based on stories or events narrated to him by his own elders. Kondem is referred to as a real person who lived a long time ago rather than as a spirit figure.

BAMBIANG

Bark painting story: **KAMAM MEKIMBA**Bark painter: **ANDREAS KANDANBUI**

Brief story of paintings: by WILLIAM ASANGA

Figure 30: Example of sago bark painting




Photo: Paul Gorecki (1987)

Panel 1: PENDAM NEKIMUNGA (Rhys Jones' painting)

(Pendam'son), Pendam, em i one pela man. Na em it gat pikinini. Na calar bilong em i black na white. This pela calar bilong em en i came up long graun na em i cam one time tambuna. Pendam na son bilong em I gat one kind colour. Very ancient colours that came with the first stories.

PPG translation and interpretation: this panel represents Nekimunga, son of Pendam. Pendam was a nice man. He had a child (Nekimunga). His colours were black and white. These colours which belong to him came out of the ground and it happened a long time ago. Pendam and his sons had/owned only these colours. These are very ancient colours which appear with the first stories/myths.

Panel 2: PUTUKUI

Putukui em i spat belong wara. Before KONDEM em i go long wara na lukim ol wara. Em i wara tasol na spat bilong wara istap, na em I no inap rausim. So Kondem em i kisim this pela spat belong wara na putim long bark.

PPG translation and interpretation: this panel is a fountain (?⁶) in the river. Before, Kondem went to the river to have a look at it. It was only a river, but it had a fountain (?⁶), he was unable to remove it. So Kondem took this fountain (?⁶) from the river and put it on his bark painting.

Figure 31: Example of sago bark painting



Photo: Paul Gorecki (1987)

Panel 3: WAIMAGN

Em i mepela secret claypot. Ol meri i no inap harim story. Calar painting belong this pela painting. Kondem em i go kisim this pela painting na putim long bark painting, WAIMAGN em i liklik clay pot tasol.

PPG translation and interpretation: this panel is about our secret clay pot. All women are not allowed to hear this story. About the colour of this painting. Kondem went to get this painting and put it on a bark, Waimagn is only a small clay pot.

Panel 4: TOKOPAI

Tokopai em I bikpela clay pot tru (looks like a huge sago storage pot). Time ol i cutim kok blood i go inside dispela pot. Ol i teaching Kondem long dispela design long clay pot na em i putim long bark painting na now mipela usim em again.

PPG translation and interpretation: Tokopai is a really big clay pot (its description reminds PPG of large sago storage pots). In the old days when the penis was ceremonially cut, its blood went inside this pot. Then the blood was put on the bark painting and now we follow/use this custom again.

-

⁶ Transition unclear

Panel 5: PENDAM (Paul Gorecki's painting)

No story.

PPG comment: although Pendam is the original character of this myth, William claims that there is no story attached to this painting. At the time, PPG felt that either William did not know the story or was not willing to tell the story attached to this painting.

Figure 32: Example of sago bark painting



Photo: Paul Gorecki (1987)

Panel 6: KINDIK

Em i go onetime hook mi Kisim (the hook I purchased at AUWIM). Before tru mipela i nogat Kindik. First time ol i linim Kondem long calar belong bark painting, at the same time ol i linim Kondem long sharpening diwai na wokim hook. Kondem em i go long wara lookim ol dispela na em i lookim na putim hook long painting.

PPG translation and interpretation: this panel is about a hook similar to the one I took (the hook I purchased at Auwim). A long time ago there was no Kindik. Then for the first time they all told Kondem about the colour belonging to this bark painting, and at the same time theu all told Kondem that he had to sharpen a piece of wood to make a hook. Kondem then went to the river looking for this, found it and put it on the bark painting.

Panel 7: MATAIOMBA

Em i onepela kind saksak diwai. Em I sanap long front bilong haus boi long wara yet. Calar belong hem em i cala belong pangal belong saksak. Em too Kondem I go kisim long wara.

PPG translation and interpretation: this is a particular type of sago palm. It is standing in the water right in front of the Men's House. Its colour is the one of the palm fronds of this sago. This too Kondem went to take at the river.

Panel 8: ETOKA ENUNGUKA

Em I hap mambu na inside long bel i gat design (mambu bilong shooting pig). Em too em I mambu bilong wara na Kondem I kisim I kom. Ol I teaching Kondem na nau mipela I wokim em yet.

PPG translation and interpretation: this is the half of a bamboo inside which it has a design (the bamboo with which arrow tips are made especially for pig hunting). This bamboo too is associated with water and Kondem went to get it and brought it back. They all taught Kondem and now we are still doing it.

Figure 33: Example of sago bark painting



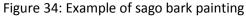
Photo: Paul Gorecki (1987)

Panel 9: WUK

Em i bigpela something tru i stap long basis (Whirlpool?). Putuku i stap inside Wuk, na onetime snake. Na I save round round long basis. Sampela time em i save Kapsaitim canoe, time wari I boil. Ol i have been linim Kondem long painting this pela something na mipela usim i stap nau.

PPG translation and interpretation: this is something really big found in a whirlpool (?). Putuku (PPG: could this be pukpuk instead, meaning 'crocodile'?) lives inside Wuk, together with a snake. They know how to go around and around this whirlpool. Sometimes the can capsize canoes, when the whirlpool is strong ('boiling'). They all taught Kondem how to paint this and now we continue to do it.

See p. 28 on Wobo and Wangu. William says that there are the 2 flutes kept inside *Haus Tambaran*. He calls them Wapaw and Wankung.






Photo: Paul Gorecki (1987)

PPG (5 September 2014): about previous comment, see my slides of William Asanga and Otto Katuk playing and dancing with male and female flutes in a most sacred rockshelter (Pundimbung; see various notes and slides about this site).

Figure 35: Bambiang Haus Tambaran




Photo: Paul Gorecki (1987)

Carved Spirit Figures

Spirit carvings, once stored in rock shelters and caves, are said to be representations of ancestral beings intimately linked to the landscape. One such figure (now in the 'Kauffmann collection') represents one of the mythical ancestral sisters whose deeds made the surface of the earth habitable for humans by creating the valleys, and, in an encounter with the spirit of the forest up on the mountain close to the sources of the rivers, to have discovered the utility of the sago palm (Kauffmann 2003:24-25). Gorecki and Jones (1987a; 1987b) were shown important stone carvings of spirit figures at a village called Amongabi, on the Karawari River (Figures 36-39).

Figure 36: Carving of Tamarat spirit



Photo: Paul Gorecki (1987)

Figure 37: Carving of Enu spirit



Photo: Paul Gorecki (1987)

Figure 38: Carving of Bowi spirit



Photo: Paul Gorecki (1987)

Figure 39: Carving of Mareri spirit




Photo: Paul Gorecki (1987)

Figure 40: Sacred carving in Pundimbung Cave (Auwim Territory)




Photo: Paul Gorecki (1987)

Over the past 40 years important and potentially ancient carvings, mortuary relics, hunting amulets, and other portable artworks have all been removed from caves and shelters to sell to international art dealers. The carvings that remain are in poor condition due to weathering (Edwards & Sullivan 2008:20).

In the 1950s-1960s many of the stone carvings and other figurines, said to have come from the caves in the hinterland were sold to art dealers from villages at the foot of the hills. Alfred Bühler, then the director of the Museum für Volkerkunde in Basel (now the Museum der Kulturen) was the first anthropologist to visit the upper Karawari in 1959, followed a few years later by Eike Haberland (University of Frankfurt), who wrote about the carved hooked figures from the cave shelters after a total of five days spent in the settlements of Auwim, Warlamas (or Kapokmeri), Imanmeri, Yamandim, and Imboin in 1961 and 1963 (Haberland 1964; Roscoe & Telban 2004:96).

The carvings were created by the Inyai-Ewa people, and rock shelters provided suitable places for the figurines (Figure 40 above). Before every minor or major hunt the hunter would call upon the individual 'helper figure' to assist him—each woodcarving according to Inyai informants is said to have a soul of its own—and the hunter would attempt to harness the soul of the carved figure to achieve success in the hunt (Kaufmann 2003:23).

By 1966 Patrol Officer M.V. O'Regan noted that many of the stone carvings and wooden carvings stored in the caves had already been sold to traders:

At Iniai village I investigated the claim that 2 European traders from ANGORAM have been buying stone carvings from the people. As a result of the investigation it was learned that the traders in question, are buying these carvings from prices varying from 5 dollar to 50 cents. I also learnt that these stone carvings are being collected by the people from the many caves that are to be found at Mt Kabrimeri at the back of Iniai village. The people also told me that they were also finding very old wooden carvings in these caves. These wooden carvings are also being sold to the traders. It is a great pity that these valuable artifacts are being removed from the caves (Amboin; O'Regan 1966-7).

Following the sale of spiritual carvings ranging from five dollars to 50 cents, Patrol Officer D. Van R. Claasen called for protection of the caves, and recommended the area be declared a national park (Kauffmann 2003:1).

The sacred sculptures that were traded to international art dealers are considered unique because they originate from numerically small population groups in a remote part of the Sepik region, and because of their clarity of expression and variety of forms (see Kauffmann, 2003:27).

The carvings stored in the rock shelters are said to be representations of ancestral beings intimately linked to the landscape. One such figure (now in the Kauffmann collection) represents one of the mythical ancestral sisters whose deeds made the surface of the earth habitable for humans by creating the valleys, and, in an encounter with the spirit of the forest up on the mountain close to the sources of the rivers, to have discovered the utility of the sago palm (Kauffmann 2003:24-25).

The hooked figures (called either *aripa* or *yipwon*, depending on the shape and perhaps purpose) had once been kept in the *haus tambaran* as part of hunting ritual for attracting good fortune on the hunt. Later, they were brought to the rock shelters and small caves above the settlements where the figures could connect the hunters and their families with the game that was much sought after. Here, the hooked figures resided, undisturbed for decades and centuries protected from the elements by the rocky hills.

Carvings from this river tributary traded to collectors have enriched museum collections in New York and Europe. These include sculptures of life-size "cult" crocodiles, the ancestral animal of the Sepik region. 105 carvings from the Karawari river tributaries (including head sculptures and male and female figures), formed the "Eike Haberland collection" which was catalogued in 1968. Their age has been estimated at between 10 and even 20 generations, and individual figures may have been carved in a period extending roughly from the 16th to 19th century, well before the arrival of Europeans.

Haberland described the older carved figures of the Upper Karawari caves (which show a striking irregularity and asymmetry), "as an example of an ancient, extinct culture of New Guinea", adding:

To be accurate about the age of this cave sculpture is rather difficult. At any rate, they are old. It seems likely that the hard wood they are made of, protected by sheltered caves from variations of temperature and humidity, should have survived for hundreds of years (Haberland 1964:ix).

The sculptures were described in 2003 as potentially "the oldest of all known works by Melanesian carvers" (Kauffmann 2003:27). Notably, the variety of form in the carvings is said to be indicative of the people's readiness to make constant changes (Ibid: 27). Carbon-14 dating of a ceremonial bowl in the "Jolika collection" (Figure 41) dates the wood to the period 1520 to 1810.

Several other pieces have been dated to the period 1630-1810. Two other *aripa* hooks bear even earlier date ranges of 1410-1640 and 1480-1670, respectively. Many of the objects that have been sold to collectors are estimated to be between two to three hundred years old (Welsch 2013, Christies Auction House).

Some of the Karawari carvings are in the hands of private collectors who specialise in buying and selling antique New Guinea art. One such object, described as a "Karawari Charm" (Figure 42) is held by a private gallery called "New Guinea tribal Art".⁷

_

⁷ http://www.new-guinea-tribal-art.com/wp/index.php/2011/11/01/new-guinea-art-wanted/

Figure 41: Ceremonial bowl at Christies Auction



Source: http://www.christies.com/lotfinder/sculptures-statues-figures/bol-ceremoniel-aceremonial-bowl-haut-karawari-5685350-details.aspx

Figure 42: Karawari charm



Source: New Guinea tribal Art.com

Ongoing Research, Activism and Management

Today the Penale people of the Upper Arafundi and Kawarari region are working to preserve the history of their people— and small groups of the Meakambut (Figure 34) are continuing to live the life of their forebears. The people have been working on the documentation project with anthropologist Nancy Sullivan (*Karawari Cave Arts* Facebook site) since 2007 and have recorded many of their own stories and collected much of their own data about the caves in an ongoing effort to keep their forest free from intruders and maintain their traditions (Kararawi Cave Arts⁸, May 13, 2014). By documenting the caves, the people are engaging in land management strategies to protect the caves and rainforest against potential development impacts such as mining and logging.

Active protection of the caves commenced with the Karawari Cave Arts Project, which began the conservation effort in 2008, as before that a lot of looting and destruction had occurred in these caves. The concerted and deliberate efforts of local people and Nancy's Sullivan's team working together since 2007 to find and document all the caves, educate the region about their importance, and learn more about the costs of development and conservation more generally, were all supported by Christensen Fund, Give2Asia, The National Geographic Society, Rainforest Norway Foundation, the Guggenheim Foundation and so many more supporters. In 2008, the conservation efforts generated an archaeological expedition by Antonio Cruz Mayor with personnel from Nancy Sullivan and Associates (NSA) and a team of participants from Easter Island, Chile, who visited caves in the Upper Karawari and Upper Arafundi area (including Pundimbung cave in Auwim) to conduct ethnographic and archaeological research.

⁸ Nancy Sullivan Facebook page https://www.facebook.com/pages/Karawari-Cave-Arts/490820780965116

Figure 43: Contemporary research




Figure 44: Meakambut at Imboim hamlet



Photo: Edwards & Sullivan (2008:5)

Edwards & Sullivan (2008)

Nancy Sullivan with her team of fieldworkers and local assistants are continuing to gather stories and genealogies pertaining to these sites. Some of the caves are little more than rough ledges, with a bare minimum of rock art, while others offer an impressive panorama of stencils and paintings (Edwards & Sullivan 2008:29). Around 300 caves and rock shelters have been located to date, and there is ongoing work to photograph and record all of these (Figure 45). The ethnographic data collected is reconstructing some of the migration histories of the people in these three separate tributary regions, and in this way helping to establish some of the land tenure precepts that can help the Penale defend their rainforest and the caves that have sustained them for generations.

Figure 45: Documenting the caves of the Upper Karawari



Photo: Karawari Cave Arts Facebook (2014)

Saving the Caves: Notes from the Field, by Nancy Sullivan

In March 2013, we discovered that a joint Malaysian-Australian company had applied for a mineral exploration license over an area that would cover most of the Karawari caves. A helicopter had dropped down into an Upper Arafundi River village with PNG Mineral Resource Authority representatives and a couple of Australians in early March, as the first and only sign of what was afoot. The cave owners with whom we have been working for 7 years quickly mobilised to create a consensus against this plan, which sounded like a done deal before any informed consent could be mustered. In April 2013, representatives from the Penale tribe, from the Alamblak, Ewa and other Upper Karawari-Arafundi communities came together in Namata, high above the majority of these caves, where people still depend entirely on their bush and are largely semi-nomadic. These historically under-represented, some would say ignored, peoples came together for a weekend meeting that represented the first coalition of these many cave peoples. It was impressive. All the Big Men of the Upper Karawari were there: Matthew Kongop represented Namata and Imboin; Jack Yulaso was there for the Meakambut; Eddie Nambu for the Imanmeri; Albert Simi for the Yamandem and Wombromus villages; Mika Wapi from Moinene, represented the Ewa; Matteos Paul and Luke Raymond were there for the Andimbit faction; James Martin for Kupin; Ipare Wapale from Awarim; Simeon Tika from Kaiam; Bonny Mapat from Yimas; Solomon Yakaman from Imboin; and Simon Yambori represented the Karawari Rural LLG Council. 541 landowners signed an anti-mining petition that weekend, and from that, was launched an international petition in support of these people, and their desire to stay on

their land, to live and improve their lifestyles as landed peoples, not displaced refugees. The international GoPetition⁹ focused on the need conserve the 300+ caves that may date to antiquity and have unknown potential importance to the history of Melanesia, and the world. This petition quickly garnered 1092 signatures and prompted the PNG Minerals Resources Authority to refrain from issuing the exploration licence. The actions by the Upper Karawari-Arafundi communities to protect their caves are in many ways a continuation of their efforts since the 1960s when they first tried to prevent contact by the Australian administration.

Figure 46: Namata meeting



Photo: Nancy Sullivan (2013)

⁹ No mining the Karawari caves. http://www.gopetition.com/petitions/no-mining-the-karawari-caves/signatures.html

Chronology of Research

- 1959 Ethnologist, Alfred Buhler, conducted a fieldtrip to the upper Korewori in 1959. Bühler, who was director of the Museum für Volkerkunde in Basel (now the Museum der Kulturen) was the first anthropologist to visit the region. ("Kultkrokodile vom Korewori," *Zeitschrift für Ethnologie* 86, pp.183-207, 1961).
- 1964 Prof. Eike Haberland wrote about the hooked figures in a 1964 article ("Zum Problem der 'Hakenfiguren' der südlichen Sepik-Region in Neuguinea," *Paideuma* 10, pp.52-71). Haberland and Siegfried Seyfarth wrote a more extensive ethnology of this region (1974: *Die Yimar am oberen Korewori (Neuguinea)*. Studien zur Kulturkunde, vol.36). Eike Haberland's *The Caves of Karawari* (New York, D'Arcy Galleries, 1968) shows dozens of carved hooked figures of approximately a metre or more in height. These figures, carved from timber were found in caves and rock shelters of the upper Korewori River, a tributary of the middle Sepik.
- 1973 Kaufmann (2003) details a study expedition to the area in 1973. After the Museum der Kulturen had acquired most of the known hooked figures, the Basel anthropologist Christian Kaufmann and his wife Annemarie Kaufmann-Heinimann visited the region to help document the collection (see Ethnographische Notizen zur Basler Korewori-Sammlung: Aus den Ergebnissen der Sepik-Expedition 1972/73, Verhandlunger der Naturforschenden Gesellschaft in Basel 84, pp.711-725, 1974).
- 1987 Archaeologists and anthropologists Paul Gorecki and Rhys Jones conducted the
 first systematic exploration of numerous caves and rock shelters, documenting ten
 major rock art friezes associated with religious and other cultural customs. Their
 confidential report recommended National protection of the general area of the sites.
 ('A New Rock Art Province in new Guinea', 1987).
- 2004 Anthropologists Borut Telban and Paul Roscoe conducted a survey of some of the foraging societies in the lower Arafundi basin related to the Korewari people (The People of the Lower Arafundi: Tropical Foragers of the New Guinea Rainforest, *Ethnology* 42(2), pp.93-115, 2004).
- 2005 Anthropologist Nancy Sullivan began visiting the hill caves and shelters and started working with the Penale people to document and record the sites. (Sullivan, N. 1998. "The Awim Caves," Paradise, Air Niuguini in-flight Magazine 129:23-25; Sago Bark Painting and the Transformation of Community Identity on the Arafundi River (*Pacific Arts Journal* 12(2):5-23, 2012).
- 2008 Edmundo Edwards and Nancy Sullivan and their team conducted short-term ethnographic and archaeological work in some of the caves. (Preliminary Report of the Cruz Mayor Rock Art Expedition to Papua New Guinea. May -July, 2008).

Reference Material

- Bühler, Alfred. 1961. Kultkrokodile vom Korewori, *Zeitschrift für Ethnologie* 86, pp. 183-207. David, Bruno and Wilson, Meredith. (eds) 2002. *Inscribed Landscapes: Marking and Making Place*. Honolulu, USA: University of Hawaii Press.
- Edwards, Edmundo and Sullivan, Nancy. 2008. Preliminary Report of the Cruz Mayor Rock Art Expedition to Papua New Guinea. May-July, 2008. An Explorers Club Flag 83 Expedition
- http://www.explorers.org/flag_reports/Edmundo_Edwards_Flag_83_Report.pdf Filer, Colin. 1990. Diversity of Cultures of Culture of Diversity? In N. Lutkehaus et al (eds) Sepik Heritage: Tradition and Change in Papua New Guinea, pp. 116-129. Bathurst, Australia: Crawford House Press.
- Foley, William A. 1991. *The Yimas language of New Guinea*. Stanford, USA: Stanford University Press.
- Forge, A. 1959a. New Guinea Diary, May 12th to August 8th. Papers of Anthony Forge, MSS 411, Box 9, Folder 4. San Diego.
- _____1959b. Typed notes: Karawari. Upper River. 24/6.5. Papers of Anthony Forge, MSS 411, Box 7, Folder 20. San Diego.
- Gorecki, Paul. 1987. Upper Karawari and Arafundi Field Notes Unpublished report, ANU.
- Gorecki, Paul and Gillieson, David (eds) 1989. A Crack in the Spine: Prehistory and ecology of the Jimi-Yuat Valley, Papua New Guinea. Townsville: James Cook University.
- Gorecki, Paul and Jones, Rhys. 1987a. A New Rock Art Province in New Guinea. Internal Report not for circulation. Department of Prehistory. Research School of Pacific Studies. Canberra: Australian National University.
- _____1987b. Rock Art of the Upper Arafundi and Upper Karawari Rivers, East Sepik
 Province. Preliminary Report October 15, 1987. Department of Prehistory, Research
 School of Pacific Studies. Canberra: Australian National University.
- Haberland, Eike. 1964. Zum Problem der 'Hakenfiguren' der südlichen Sepik-Region in Neuguinea, *Paideuma* 10, pp. 52-71.
- _____1966. Zur Ethnographie der Alfendio-Region (Sudlicher Sepik District, Neuguinea).

 Jahrbuch des Museum fur Folkerkunde zu Leipzig 23:33-67, Tafeln X XIV.
- _____1968. *The Caves of Karawari*. New York: D'Arcy Galleries.
- Haberland, Eike and Seyfarth, Siegfried. 1974. *Die Yimar am oberen Korewori (Neuguinea)*. Studien zur Kulturkunde, vol. 36. Weisbaden: Franz Steiner.
- Hamson, Michael. 2013. *Collecting New Guinea Art: Douglas Newton, Harry Beran and Thomas Schulltze-Westrum*. Los Angeles: Michael Hamson.
- Jones, Rhys. 1987. Upper Karawari and Arafundi Field Notes. Unpublished report, ANU.
- Kaufmann, Christian 1974. Ethnographische Notizen zur Basler Korewori-Sammlung: Aus den Ergebnissen der Sepik-Expedition 1972/73, Verhandlunger der Naturforschenden Gesellschaft in Basel 84, pp. 711-725.
- Kaufmann, Christian. 2003. *Korewori—Magic Art from the Rainforest*. Translated from German by Robert Williamson. Exh. cat. Basel: Museum der Kulturen; Belair, SA, Australia: Crawford House.

- Lutkehaus, Nancy, Kaufmann, Christian, Mitchell, William, Newton, Douglas, Osmundsen, Lita, Schuster, Meinhard (eds) 1990. *Sepik Heritage: Tradition and Change in Papua New Guinea*. Durham, North Carolina: Carolina Academic Press.
- Newton, Douglas. 1971. *Crocodile and Cassowary: Religious Art of the Upper Sepik River, New Guinea*. New York: The Museum of Primitive Art.
- O'Regan, M.V. 1967. Patrol Report 5/1966-7. Amboin Patrol Post.
- Redmond, H.J. 1961. Patrol Report 2/1961-2: Karawari and Wogupmeri Rivers. Amboin Patrol Post.
- Redmond, H.J. 1962. Patrol Report 3/1961-2: Karawari. Amboin Patrol Post.
- Roscoe, Paul and Borut Telban. 2004. The People of the Lower Arafundi: Tropical Foragers of the New Guinea Rainforest. *Ethnology*, 42(2):93-115.
- Schuster, Meinhard. 1990. Aspects of the Aibom Concept of History. In N. Lutkehaus et al (eds) *Sepik Heritage: Tradition and Change in Papua New Guinea*, pp.7-19. Durham, North Carolina: Carolina Academic Press.
- Smith, S.H. 1967. Patrol Report 6/1966-7: Arafundi. Amboin Patrol Post.
- Stobart, J.T. 1964. Patrol Report 1/64-5: Upper Arafundi. Amboin Patrol Post.
- Sullivan, Nancy. 1998. The Awim Caves, *Paradise*, Air Niuguini in-flight Magazine, 129:23-25.

 ______2012. Sago Bark Painting and the Transformation of Community Identity on the Arafundi River. *Pacific Arts Journal*, 12(2):5-23.
- Swadling, Pamela, Hauser Schaublin, Brigitta, Gorecki, Paul and Tiesler, Frank. 1988. *The Sepik-Ramu: An Introduction*. Papua New Guinea National Museum, Port Moresby.
- Welsch, Robert. 2013. *A Ceremonial Bowl* Haut-Karawari (Korewori), Moyen-Sépik, Province du Sépik Oriental, Papouasie Nouvelle-Guinée, 1520-1810. Christie's Auction House, Paris. http://www.christies.com/lotfinder/sculptures-statues-figures/bolceremoniel-a-ceremonial-bowl-haut-karawari-5685350-details.aspx

Special Acknowledgements

The Arafundi River Communities for their generosity in providing superb assistance, knowledge and stories to Paul Gorecki and Rhys Jones during their fieldwork in 1987.

The PNG National Museum and Art Gallery for their advocacy and protection of Papua New Guinea's cultural heritage.

Paul Gorecki for his detailed field-notes, digital slides, fieldwork memories, generous support, and diligent attention to detail in co-authoring this paper.

Rhys Jones for his detailed field-notes and photos. We hope this paper honours your work in the Arafundi region.

Bill Foley for his invaluable advice on people from the Arafundi River and for the use of his field base at Yimas.

Nancy Sullivan for her ethnographic knowledge, dedicated support and ongoing research undertaken through the Karawari Cave Arts Project

(http://www.globalgiving.org/donate/24116/the-karawari-cave-arts-project/info/) (http://www.jcu.edu.au/cairnsinstitute/info/resources/JCU_078529.html)

Matthew Leavesley for his review of the report and extensive knowledge of PNG archaeology.

Michael Wood for his review of an early version of the report and constructive comments.

The Cairns Institute, James Cook University, for providing the institutional support for research, editing and publishing.

THE CAIRNS INSTITUTE Researching tropical societies

